# Wiltshire Highways Maintenance Pewsey Area Board

## 2019 - 2023

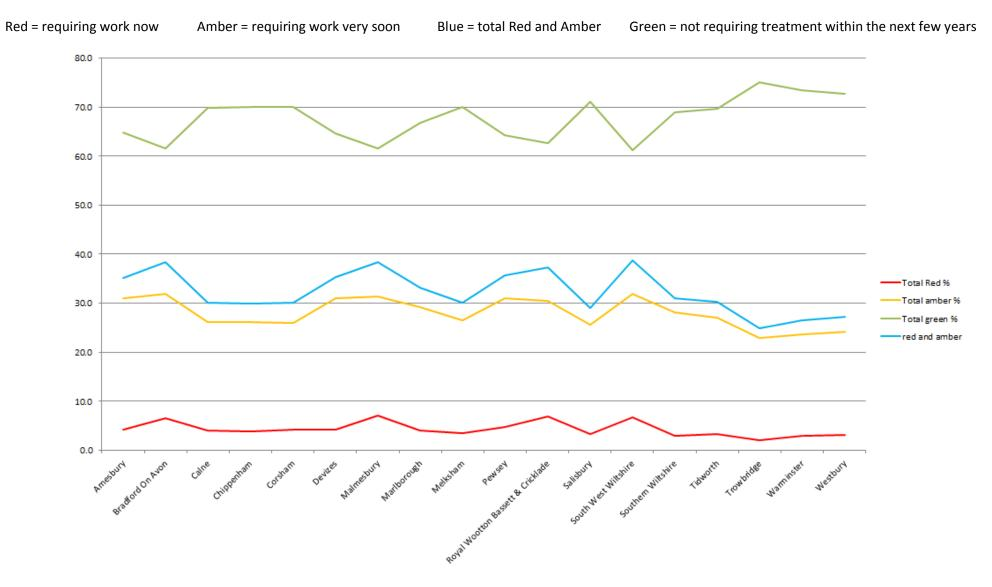


March 2019



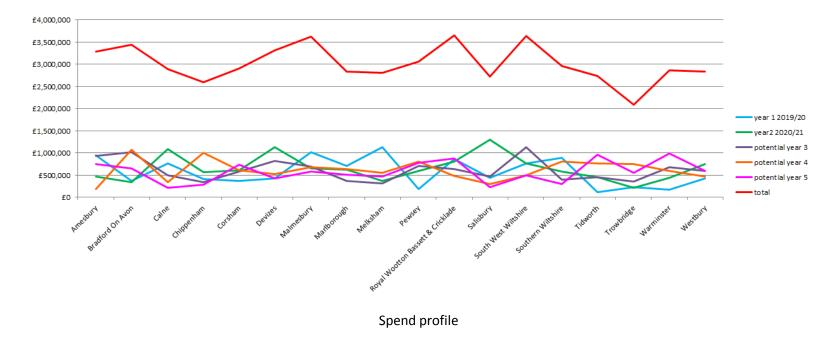
#### CURRENT CONDITION BY AREA BOARD

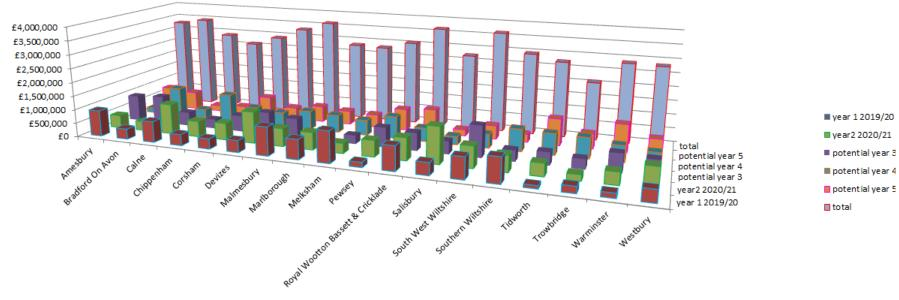
#### TOTAL LENGTH OF THE ADOPTED NETWORK REQUIRING MAINTENANCE



needs

The budget has been allocated in accordance with the need for maintenance in each area board, spend will vary in each board area where substantial interventions are required.





	Amesbury	Bradford On Avon	Calne	Chippenham	Corsham	Devizes	Malmesbury	Marlborough	Melksham	Pewsey
year 1 2019/20	£939,854	£372,664	£756,486	£402,841	£369,374	£427,307	£1,021,460	£710,000	£1,121,644	£179,614
year2 2020/21	£464,617	£338,694	£1,092,637	£569,240	£611,695	£1,135,203	£648,794	£626,032	£360,881	£586,336
potential year 3	£936,905	£1,011,484	£497,742	£342,066	£580,406	£812,893	£696,000	£364,490	£307,395	£709,027
potential year 4	£188,128	£1,070,833	£333,492	£1,008,116	£610,000	£516,847	£680,000	£631,845	£553,138	£800,000
potential year 5	£750,000	£650,000	£209,643	£275,850	£740,000	£419,866	£576,628	£503,251	£463,214	£780,000
total	£3,279,504	£3,443,675	£2,890,000	£2,598,113	£2,911,475	£3,312,116	£3,622,882	£2,835,618	£2,806,272	£3,054,977

	Royal Wootton Bassett & Cricklade	Salisbury	South West Wiltshire	Southern Wiltshire	Tidworth	Trowbridge	Warminster	Westbury	total
year 1 2019/20	£865,485	£438,642	£759,052	£888,085	£107,343	£230,865	£166,518	£430,377	£10,187,611
year2 2020/21	£798,401	£1,297,800	£763,473	£576,393	£450,030	£210,600	£439,452	£744,367	£11,714,645
potential year 3	£636,729	£460,925	£1,127,228	£397,967	£455,528	£355,284	£671,490	£591,023	£10,954,582
potential year 4	£487,199	£300,000	£500,168	£800,424	£758,019	£741,906	£587,426	£471,546	£11,039,087
potential year 5	£870,432	£230,716	£490,954	£292,659	£965,347	£544,000	£990,772	£590,000	£10,343,332
total	£3,658,246	£2,728,083	£3,640,875	£2,955,528	£2,736,267	£2,082,655	£2,855,658	£2,827,313	£54,239,257

The current spend profile has been as closely matched to the needs graph some area boards such as Trowbridge have not had their full year 5 commitment, the spend profile and schemes will be reviewed annually.

The following pages detail the schemes that have been considered in the 5year plan,

#### PEWSEY AREA BOARD

Road number	lifecycle number	General description	Description from	Description to	Treatment	Length	Year
A338	PEWS_19_0001	SD0431 - A338 SOUTH OF BURBAGE	THE POULTRY HOUSES BEND	BURBAGE ROUNDABOUT	SURFACE DRESSING	2030	2019/20

KALSTONE ROAD	PEWS_20_0001	KELSTON ROAD, LITTLE BEDWYN	THE HARROW RESTURANT	COMPLETE LENGTH	SURFACING	626	2020/21
A338	PEWS_20_0002	A338 BURBAGE TO COUNTY BOUNDARY	BURBAGE ROUNDABOUT	COUNTY BOUNDARY	SURFACE TREATMENT	11648	2020/21

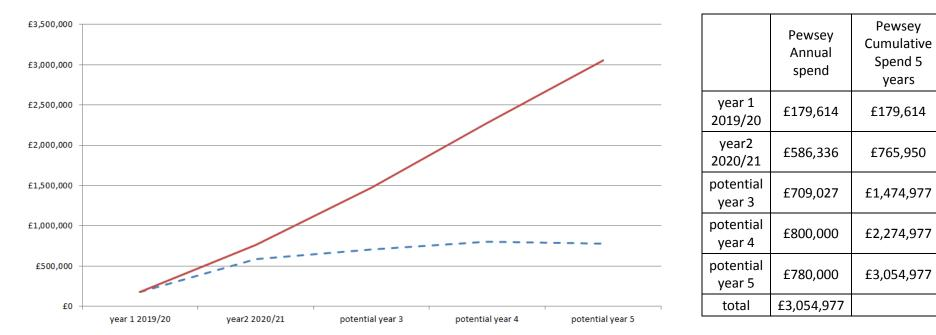
A345	PEWS_21_0001	A345 OARE TO CLENCH COMMON	OARE	CLENCH COMMON	SURFACE TREATMENT	1306	2021/22
UC	PEWS_21_0002	ASTLEY CLOSE, PEWSEY			SURFACING	339	2021/22
C269	PEWS_21_0003	SUNNYHILL LANE, PEWSEY			SURFACE TREATMENT	3425	2021/22
A338	PEWS_21_0004	A338 BURBAGE BENDS			SURFACING	твс	2021/22
A345	PEWS_21_0005	A345 SALISBURY RD PEWSEY	B3087 HIGH ST	30MPH PEWSEY SOUTH	SURFACING	840	2021/22
B3087	PEWS_21_0006	B3087 BURBAGE ROAD	40 MPH EAST MILTON LILBOURNE	EASTON ROYAL CROSS ROADS	REQUIRES REVIEW	2850	2021/22
UC	PEWS_21_0007	SWAN MEADOW (SPINE) PEWSEY	GREEN DROVE	END	REQUIRES REVIEW	590	2021/22

A345	PEWS_22_0001	A345 WOODBRIDGE TO UPAVON	WOODBRIDGE RAB	UPAVON VILLAGE	SURFACING	2160	2022/23
A345	PEWS_22_0002	MARKET PLACE/NORTH ST/MARLBOROUGH ROAD	40MPH PEWSEY	B3087 HIGH ST	REQUIRES REVIEW	790	2022/23
C8	PEWS_22_0003	WILCOT ROAD	A345 MARLBOROUGH ROAD	WOODBOROUGH RD JCT AREA APPX HSE NO 94	REQUIRES REVIEW	780	2022/23
A342	PEWS_22_0004	A342 UPAVON ROAD	30 MPH UPAVON	MARLBOROUGH ROAD (EVERLEIGH)	REQUIRES REVIEW	7370	2022/23

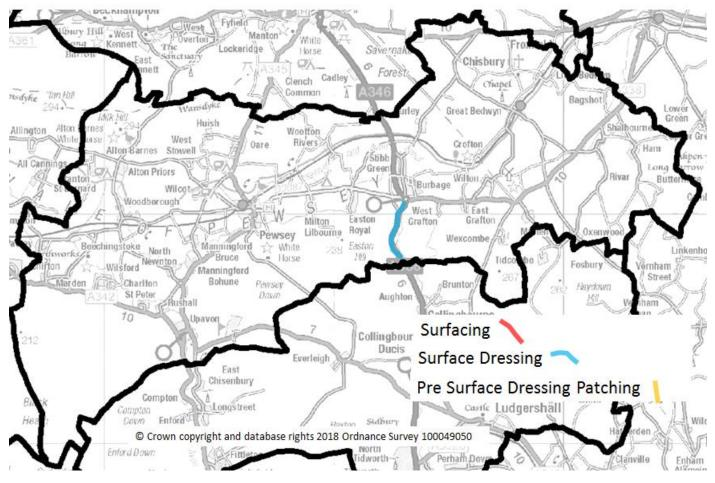
	PEWS_22_0005	HAINES TERRACE, THE LINKS AND BROADFIELDS PEWSEY	THE CRESCENT INC THE LINKS	HAINES TERRACE (WHOLE LOOP)	REQUIRES REVIEW	880	2022/23
C205	PEWS_22_0006	WOOLFHALL ROAD AREA AROUND MANOR	START OF PULL IN	TOP OF HILL TO EAST OF WOOLFHALL FARM	REQUIRES REVIEW	600	2022/23

A345	PEWS_23_0001	A345 NORTH OF PROSPECT TO DOG HOUSE TRACK	A345 50MPH PROSPECT	DOG HOUSE TRACK	REQUIRES REVIEW	4000	2023/24
UC	PEWS_23_0002	RAFFIN LANE (PEWSEY)	SWAN ROAD	END	REQUIRES REVIEW	470	2023/24
A345	PEWS_23_0003	Y JUNCTION NORTH TO 30 MPH (UPAVON)	SPUR TO UPAVON	A342 DEVIZES ROAD (UPAVON)	REQUIRES REVIEW	680	2023/24
C267	PEWS_23_0004	WOOTTON RIVERS MAIN ROAD PART FOREST ROAD	RAILWAY LANE	SOUTH BANK	REQUIRES REVIEW	560	2023/24
C74	PEWS_23_0005	SHALBOURNE ROAD	THE OLD VICARIDGE / CHRIST CHURCH	OXENWOOD	REQUIRES REVIEW	1110	2023/24

- - Pewsey Annual spend ---- Pewsey Cumulative Spend 5 years



### PEWSEY AREA BOARD 2019/20 OVERVIEW



A338 FROM THE POULTRY HOUSES BEND TO BURBAGE ROUNDABOUT Length 2030m, Surface Dressing, surfacing sections on bends to be carried out at a future date

